# Subject: Geography

Cycle: A



# How do we get there?

Make simple maps, follow simple maps when walking on different routes.



Daily collection of weather information, measure temperature, rainfall, look for patterns. Observe the seasons.

### Where do I live?

Walks around Barrow Hill and the local area learning about the features of where they live







# The World and my School

Barrow

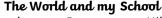






# Conservation of bees (fieldwork)

Plan the journey then visit Manchester. Look at changes over time, environmental issues facing the city and solutions for the future.



Hill, Study Chesterfield, Derbyshire and the UK observing physical and human features



### The Local Area and Tulim Mexico

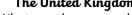
Visit Sheffield. Compare the physical and human features, urban locality, city/ town/ village. Use different maps and plan routes.



### The United Kingdom

What are the geographical features of the UK and my





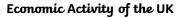
region?





## Rivers (fieldwork)

Fairtrade, how a locations fits it's wider geographical location, explain what a place might be like in the future



What is the economic activity of the UK, and how sustainable is



# Subject: Geography

Cycle: B



## How do we get there?

Make simple maps, follow simple maps when walking on different routes.

#### What is the weather like?

Daily collection of weather information, measure temperature, rainfall, look for patterns. Observe the seasons.

#### Where do I live?

Walks around Barrow Hill and the local area learning about the features of where they live







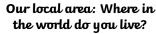






# My region and Campania, Italy

What are the similarities and differences between my region and Campania, Italy?



Physical and human features of Barrow Hill and Chesterfield. Collect data from surveys, fieldwork, observation skills. Observe weather patters, seasons, conservation. Set up weather stations and charts. Compare to another locality – Sherwood Forest.





©E⁄a EURO2024









Project based. Study the location using a range of maps and atlases of different scales and sizes.. What are the similarities and differences comparing physical and human geography.









## Going for Gold: Spain

Project based. Study the location using a range of maps and atlases of different scales and sizes.. What are the similarities and differences comparing physical and human geography.

# My Region and the Western US

What are the similarities and differences between my region and the Western United States?

## Going for Gold: France

Project based. Study the location using a range of maps and atlases of different scales and sizes. What are the similarities and differences comparing physical and human geography.